
ATTACHMENT C

MAPS AND TABLES OF AREA DESIGNATIONS FOR STATE AND NATIONAL AMBIENT AIR QUALITY STANDARDS



ATTACHMENT C

MAPS AND TABLES OF AREA DESIGNATIONS FOR STATE AND NATIONAL AMBIENT AIR QUALITY STANDARDS

This attachment fulfills the requirement of Health and Safety Code section 40718 for the Board to publish maps that identify areas where one or more violations of any State ambient air quality standard (State standard) or national ambient air quality standard (national standard) have been measured. The national standards are those promulgated under section 109 of the federal Clean Air Act (42 U.S.C. 7409).

This attachment is divided into three parts. The first part comprises a table showing the levels, averaging times, and measurement methods for each of the State and national standards. This is followed by a section containing maps and tables showing the 2011 area designations for each pollutant for which there is a State standard in the California Code of Regulations, title 17, section 70200. The last section contains maps and tables showing the most current area designations for the national standards for those pollutants with areas designated as nonattainment.

		Ambient	Air Qual	ity Standa	rds	
Pollutant	Averaging	California S	tandards 1	Fe	ederal Standards 2	
Pollutant	Time	Concentration ³	Method ⁴	Primary 3,5	Secondary 3,6	Method 7
0 (0)	1 Hour	0.09 ppm (180 µg/m ³)	Ultraviolet	1	Same as	Ultraviolet
Ozone (O ₃)	8 Hour	0.070 ppm (137 μg/m³)	Photometry	0.075 ppm (147 μg/m ³)	Primary Standard	Photometry
Respirable Particulate	24 Hour	50 μg/m ³	Gravimetric or	150 μg/m ³	Same as	Inertial Separation
Matter (PM10)	Annual Arithmetic Mean	20 μg/m ³	Beta Attenuation	_	Primary Standard	and Gravimetric Analysis
Fine Particulate	24 Hour	No Separate St	ate Standard	35 μg/m ³	Same as	Inertial Separation
Matter (PM2.5)	Annual Arithmetic Mean	12 μg/m ³	Gravimetric or Beta Attenuation	15.0 μg/m ³	Primary Standard	and Gravimetric Analysis
Carbon	8 Hour	9.0 ppm (10mg/m ³)		9 ppm (10 mg/m ³)	None	Non-Dispersive Infrared Photometry
Monoxide	1 Hour	20 ppm (23 mg/m ³)	Non-Dispersive Infrared Photometry (NDIR)	35 ppm (40 mg/m ³)	Notice	(NDIR)
(00)	8 Hour (Lake Tahoe) 6 ppm (7 mg/m ²)		(1.2.1.)	-	-	_
Nitrogen Dioxide	Annual Arithmetic Mean	0.030 ppm (57 µg/m3)	Gas Phase	53 ppb (100 μg/m³) (see footnote 8)	Same as Primary Standard	Gas Phase
(NO ₂)	1 Hour	0.18 ppm (339 μg/m ³)	Chemiluminescence	100 ppb (188 µg/m³) (see footnote 8)	None	Chemiluminescence
Sulfur	24 Hour	0.04 ppm (105 µg/m ³)		_	-	Ultraviolet
Dioxide (SO ₂)	3 Hour	_	Ultraviolet Fluorescence	_	0.5 ppm (1300 µg/m³) (see footnote 9)	Flourescence; Spectrophotometry (Pararosaniline
(302)	1 Hour	0.25 ppm (655 μg/m ³)		75 ppb (196 μg/m³) (see footnote 9)	_	Method) ⁹
	30 Day Average	1.5 µg/m ³		_	1-	
Lead ¹⁰	Calendar Quarter	-	Atomic Absorption	1.5 μg/m³	Same as	High Volume Sampler and Atomic
	Rolling 3-Month Average ¹¹	_		0.15 μg/m ³	Primary Standard	Absorption
Visibility Reducing Particles	ucing 8 Hour miles or more for Lake T		nore (0.07 — 30 ahoe) due to umidity is less than ta Attenuation and		No	
Sulfates	lifates 24 Hour 25 μg/m ³		Ion Chromatography		Federal	
Hydrogen Sulfide	1 Hour 0.03 ppm (42 µg/m²)		Ultraviolet Fluorescence		Standards	
Vinyl Chloride ¹⁰	24 Hour	0.01 ppm (26 µg/m³)	Gas Chromatography			
See footnotes	s on next page					

For more information please call ARB-PIO at (916) 322-2990

California Air Resources Board (09/08/10)

- California standards for ozone, carbon monoxide (except Lake Tahoe), sulfur dioxide (1 and 24 hour), nitrogen dioxide, suspended particulate matter—PM10, PM2.5, and visibility reducing particles, are values that are not to be exceeded. All others are not to be equaled or exceeded. California ambient air quality standards are listed in the Table of Standards in Section 70200 of Title 17 of the California Code of Regulations.
- 2. National standards (other than ozone, particulate matter, and those based on annual averages or annual arithmetic mean) are not to be exceeded more than once a year. The ozone standard is attained when the fourth highest eight hour concentration in a year, averaged over three years, is equal to or less than the standard. For PM10, the 24 hour standard is attained when the expected number of days per calendar year with a 24-hour average concentration above 150 μg/m³ is equal to or less than one. For PM2.5, the 24 hour standard is attained when 98 percent of the daily concentrations, averaged over three years, are equal to or less than the standard. Contact U.S. EPA for further clarification and current federal policies.
- 3. Concentration expressed first in units in which it was promulgated. Equivalent units given in parentheses are based upon a reference temperature of 25°C and a reference pressure of 760 torr. Most measurements of air quality are to be corrected to a reference temperature of 25°C and a reference pressure of 760 torr, ppm in this table refers to ppm by volume, or micromoles of pollutant per mole of gas.
- Any equivalent procedure which can be shown to the satisfaction of the ARB to give equivalent results at or near the level of the air quality standard may be used.
- National Primary Standards: The levels of air quality necessary, with an adequate margin of safety to protect the public health.
- National Secondary Standards: The levels of air quality necessary to protect the public welfare from any known or anticipated adverse effects of a pollutant.
- Reference method as described by the EPA. An "equivalent method" of measurement may be used but must have a "consistent relationship to the reference method" and must be approved by the EPA.
- 8. To attain this standard, the 3-year average of the 98th percentile of the daily maximum 1-hour average at each monitor within an area must not exceed 0.100 ppm (effective January 22, 2010). Note that the EPA standards are in units of parts per billion (ppb). California standards are in units of parts per million (ppm). To directly compare the national standards to the California standards the units can be converted from ppb to ppm. In this case, the national standards of 53 ppb and 100 ppb are identical to 0.053 ppm and 0.100 ppm, respectively.
- 9. On June 2, 2010, the U.S. EPA established a new 1-hour SO₂ standard, effective August 23, 2010, which is based on the 3-year average of the annual 99th percentile of 1-hour daily maximum concentrations. EPA also proposed a new automated Federal Reference Method (FRM) using ultraviolet technology, but will retain the older pararosaniline methods until the new FRM have adequately permeated State monitoring networks. The EPA also revoked both the existing 24-hour SO₂ standard of 0.14 ppm and the annual primary SO₂ standard of 0.030 ppm, effective August 23, 2010. The secondary SO₂ standard was not revised at that time; however, the secondary standard is undergoing a separate review by EPA. Note that the new standard is in units of parts per billion (ppb). California standards are in units of parts per million (ppm). To directly compare the new primary national standard to the California standard the units can be converted to ppm. In this case, the national standard of 75 ppb is identical to 0.075 ppm.
- 10. The ARB has identified lead and vinyl chloride as 'toxic air contaminants' with no threshold level of exposure for adverse health effects determined. These actions allow for the implementation of control measures at levels below the ambient concentrations specified for these pollutants.
- 11. National lead standard, rolling 3-month average: final rule signed October 15, 2008.

For more information please call ARB-PIO at (916) 322-2990

California Air Resources Board (09/08/10)

[This page intentionally left blank]

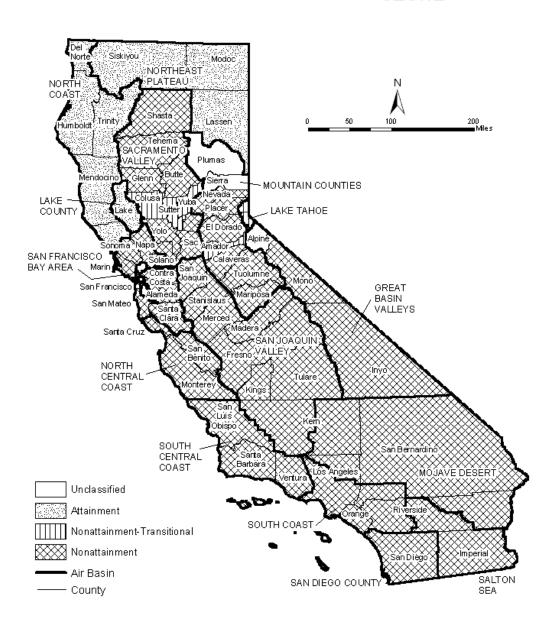
Area Designations for the State Ambient Air Quality Standards

The following maps and tables show the area designations for each pollutant with a State standard set forth in the California Code of Regulations, title 17, section 60200. Each area is identified as attainment, nonattainment, nonattainment-transitional, or unclassified for each pollutant, as shown below:

Attainment A
Nonattainment N
Nonattainment-Transitional NT
Unclassified U

In general, the Board designates areas by air basin for pollutants with a regional impact and by county for pollutants with a more local impact. However, when there are areas within an air basin or county with distinctly different air quality deriving from sources and conditions not affecting the entire air basin or county, the Board may designate a smaller area. Generally, when boundaries of the designated area differ from the air basin or county boundaries, the description of the specific area is referenced at the bottom of the summary table.

2011 Area Designations for State Ambient Air Quality Standards OZONE



California Ambient Air Quality Standards Area Designations for Ozone ⁽¹⁾

	N	NT	U	Α		N	NT	U	Α
GREAT BASIN VALLEYS AIR BASIN					NORTH COAST AIR BASIN				Х
Alpine County			Χ		NORTHEAST PLATEAU AIR BASIN				Χ
Inyo County	Х				SACRAMENTO VALLEY AIR BASIN				
Mono County	Х				Colusa County		Х		
LAKE COUNTY AIR BASIN				Χ	Sutter and Yuba Counties		Χ		
LAKE TAHOE AIR BASIN		Х			Remainder of Air Basin	Х			
MOJAVE DESERT AIR BASIN	Х				SALTON SEA AIR BASIN	Х			
MOUNTAIN COUNTIES AIR BASIN					SAN DIEGO AIR BASIN	Х			
Amador County	Х				SAN FRANCISCO BAY AREA AIR BASIN	Х			
Calaveras County	Х				SAN JOAQUIN VALLEY AIR BASIN	Х			
El Dorado County (portion)	Х				SOUTH CENTRAL COAST AIR BASIN	Х			
Mariposa County	Х				SOUTH COAST AIR BASIN	Х			
Nevada County	Х								
Placer County (portion)	Х								
Plumas County			Х						
Sierra County			Χ						
Tuolumne County	Х								
NORTH CENTRAL COAST AIR BASIN	Х								

⁽¹⁾ AB 3048 (Olberg) and AB 2525 (Miller) signed into law in 1996, made changes to Health and Safety Code, section 40925.5. One of the changes allows nonattainment districts to become nonattainment-transitional for ozone by operation of law. Similarly, nonattainment-transitional districts revert back to nonattainment by operation of law.

2011 Area Designations for State Ambient Air Quality Standards PM10



TABLE 2

California Ambient Air Quality Standards Area Designation for Suspended Particulate Matter (PM10)

	N	U	Α		N	U	Α
GREAT BASIN VALLEYS AIR BASIN	Х			NORTH CENTRAL COAST AIR BASIN	Х		
LAKE COUNTY AIR BASIN			Χ	NORTH COAST AIR BASIN			
LAKE TAHOE AIR BASIN	Х			Sonoma County (portion)			Χ
MOJAVE DESERT AIR BASIN	Х			Remainder of Air Basin	Х		
MOUNTAIN COUNTIES AIR BASIN				NORTHEAST PLATEAU AIR BASIN			
Amador County		Χ		Siskiyou County			Χ
Calaveras County	Х			Remainder of Air Basin	Х		
El Dorado County (portion)	Х			SACRAMENTO VALLEY AIR BASIN	Х		
Mariposa County				SALTON SEA AIR BASIN	Х		
- Yosemite National Park	Х			SAN DIEGO AIR BASIN	Х		
- Remainder of County		Χ		SAN FRANCISCO BAY AREA AIR BASIN	Х		
Nevada County	Х			SAN JOAQUIN VALLEY AIR BASIN	Х		
Placer County (portion)	Х			SOUTH CENTRAL COAST AIR BASIN	Х		
Plumas County	Х			SOUTH COAST AIR BASIN	Х		
Sierra County	Х						
Tuolumne County		Х					

2011 Area Designations for State Ambient Air Quality Standards PM2.5



California Ambient Air Quality Standards Area Designations for Fine Particulate Matter (PM2.5)

	N	U	Α		N	U	Α
GREAT BASIN VALLEYS AIR BASIN			Х	SALTON SEA AIR BASIN			
LAKE COUNTY AIR BASIN			Х	Imperial County			
LAKE TAHOE AIR BASIN			Х	- City of Calexico (3)	Χ		
MOJAVE DESERT AIR BASIN				Remainder of Air Basin		Χ	
San Bernardino County				SAN DIEGO AIR BASIN	Χ		
- County portion of federal Southeast	x			SAN FRANCISCO BAY AREA AIR BASIN	Χ		
Desert Modified AQMA for Ozone (1)	^			SAN JOAQUIN VALLEY AIR BASIN	Χ		
Remainder of Air Basin		Х		SOUTH CENTRAL COAST AIR BASIN			
MOUNTAIN COUNTIES AIR BASIN				San Luis Obispo County			Χ
Plumas County				Santa Barbara County		Χ	
- Portola Valley (2)	Х			Ventura County	Χ		
Remainder of Air Basin		Χ		SOUTH COAST AIR BASIN	Χ		
NORTH CENTRAL COAST AIR BASIN			Χ				
NORTH COAST AIR BASIN		Х					
NORTHEAST PLATEAU AIR BASIN		Χ					
SACRAMENTO VALLEY AIR BASIN							
Butte County	Х						
Colusa County			Χ				
Placer County (portion)			Χ				
Sacramento County	Х						
Shasta County			Х				
Sutter and Yuba Counties			Χ				
Remainder of Air Basin		Χ					

⁽¹⁾ California Code of Regulations, title 17, section 60200(b)

⁽²⁾ California Code of Regulations, title 17, section 60200(c)

⁽³⁾ California Code of Regulations, title 17, section 60200(a)

2011
Area Designations for State
Ambient Air Quality Standards
CARBON MONOXIDE

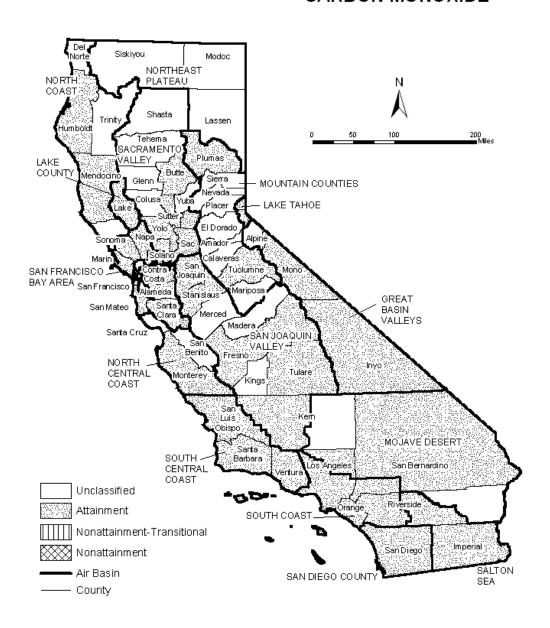


TABLE 4

California Ambient Air Quality Standards Area Designation for Carbon Monoxide*

	N	NT	U	Α		N	NT	U	Α
GREAT BASIN VALLEYS AIR BASIN					SACRAMENTO VALLEY AIR BASIN				
Alpine County			Χ		Butte County				Χ
Inyo County				Х	Colusa County			Χ	
Mono County				Χ	Glenn County			Χ	
LAKE COUNTY AIR BASIN				Χ	Placer County (portion)				Χ
LAKE TAHOE AIR BASIN				Χ	Sacramento County				Χ
MOJAVE DESERT AIR BASIN					Shasta County			Χ	
Kern County (portion)			Χ		Solano County (portion)				Χ
Los Angeles County (portion)				Χ	Sutter County				Χ
Riverside County (portion)			Χ		Tehama County			Χ	
San Bernardino County (portion)				Χ	Yolo County				Χ
MOUNTAIN COUNTIES AIR BASIN					Yuba County			Χ	
Amador County			Χ		SALTON SEA AIR BASIN				
Calaveras County			Χ		Imperial County				Χ
El Dorado County (portion)			Χ		Riverside County (portion)				Χ
Mariposa County			Χ		SAN DIEGO AIR BASIN				Χ
Nevada County			Χ		SAN FRANCISCO BAY AREA AIR BASIN				Χ
Placer County (portion)			Χ		SAN JOAQUIN VALLEY AIR BASIN				
Plumas County				Χ	Fresno County				Χ
Sierra County			Χ		Kern County (portion)				Χ
Tuolumne County				Χ	Kings County			Χ	
NORTH CENTRAL COAST AIR BASIN					Madera County			Χ	
Monterey County				Х	Merced County			Χ	
San Benito County			Χ		San Joaquin County				Χ
Santa Cruz County			Χ		Stanislaus County				Χ
NORTH COAST AIR BASIN					Tulare County				Х
Del Norte County			Χ		SOUTH CENTRAL COAST AIR BASIN				Χ
Humboldt County				Χ	SOUTH COAST AIR BASIN				
Mendocino County				Х	Los Angeles County (portion)				Χ
Sonoma County (portion)			Χ		Orange County				Χ
Trinity County			Χ		Riverside County (portion)				Χ
NORTHEAST PLATEAU AIR BASIN			Χ		San Bernardino County (portion)				Χ

^{*} The area designated for carbon monoxide is a county or portion of a county

2011
Area Designations for State
Ambient Air Quality Standards
NITROGEN DIOXIDE



California Ambient Air Quality Standards Area Designation for Nitrogen Dioxide

	N	U	Α		N	U	Α
GREAT BASIN VALLEYS AIR BASIN			Χ	SACRAMENTO VALLEY AIR BASIN			Χ
LAKE COUNTY AIR BASIN			Χ	SALTON SEA AIR BASIN			Χ
LAKE TAHOE AIR BASIN			Χ	SAN DIEGO AIR BASIN			Χ
MOJAVE DESERT AIR BASIN			Χ	SAN FRANCISCO BAY AREA AIR BASIN			Χ
MOUNTAIN COUNTIES AIR BASIN			Χ	SAN JOAQUIN VALLEY AIR BASIN			Х
NORTH CENTRAL COAST AIR BASIN			Χ	SOUTH CENTRAL COAST AIR BASIN			Х
NORTH COAST AIR BASIN			Χ	SOUTH COAST AIR BASIN	Х		
NORTHEAST PLATEAU AIR BASIN			Χ				

2011
Area Designations for State
Ambient Air Quality Standards
SULFUR DIOXIDE



California Ambient Air Quality Standards Area Designation for Sulfur Dioxide*

		_					_
	N	U	Α		N	U	Α
GREAT BASIN VALLEYS AIR BASIN			Χ	SACRAMENTO VALLEY AIR BASIN			Χ
LAKE COUNTY AIR BASIN			Χ	SALTON SEA AIR BASIN			Χ
LAKE TAHOE AIR BASIN			Χ	SAN DIEGO AIR BASIN			Χ
MOJAVE DESERT AIR BASIN			Χ	SAN FRANCISCO BAY AREA AIR BASIN			Х
MOUNTAIN COUNTIES AIR BASIN			Х	SAN JOAQUIN VALLEY AIR BASIN			Х
NORTH CENTRAL COAST AIR BASIN			Χ	SOUTH CENTRAL COAST AIR BASIN			Х
NORTH COAST AIR BASIN			Х	SOUTH COAST AIR BASIN			Х
NORTHEAST PLATEAU AIR BASIN			Х				

^{*} The area designated for sulfur dioxide is a county or portion of a county

2011 Area Designations for State Ambient Air Quality Standards SULFATES



California Ambient Air Quality Standards Area Designation for Sulfates

	N	U	Α		N	U	Α
GREAT BASIN VALLEYS AIR BASIN			Χ	SACRAMENTO VALLEY AIR BASIN			Х
LAKE COUNTY AIR BASIN			Χ	SALTON SEA AIR BASIN			Х
LAKE TAHOE AIR BASIN			Χ	SAN DIEGO AIR BASIN			Х
MOJAVE DESERT AIR BASIN			Χ	SAN FRANCISCO BAY AREA AIR BASIN			Х
MOUNTAIN COUNTIES AIR BASIN			Χ	SAN JOAQUIN VALLEY AIR BASIN			Х
NORTH CENTRAL COAST AIR BASIN			Χ	SOUTH CENTRAL COAST AIR BASIN			Х
NORTH COAST AIR BASIN			Χ	SOUTH COAST AIR BASIN			Х
NORTHEAST PLATEAU AIR BASIN			Χ				

2011 Area Designations for State Ambient Air Quality Standards LEAD



California Ambient Air Quality Standards Area Designations for Lead (particulate)*

	N	U	Α		N	U	Α
GREAT BASIN VALLEYS AIR BASIN			Χ	SALTON SEA AIR BASIN			Х
LAKE COUNTY AIR BASIN			Χ	SAN DIEGO AIR BASIN			Х
LAKE TAHOE AIR BASIN			Χ	SAN FRANCISCO BAY AREA AIR BASIN			Х
MOJAVE DESERT AIR BASIN			Х	SAN JOAQUIN VALLEY AIR BASIN			Х
MOUNTAIN COUNTIES AIR BASIN			Χ	SOUTH CENTRAL COAST AIR BASIN			Х
NORTH CENTRAL COAST AIR BASIN			Х	SOUTH COAST AIR BASIN			
NORTH COAST AIR BASIN			Χ	Los Angeles County	Х		
NORTHEAST PLATEAU AIR BASIN			Х	Remainder of Air Basin			Х
SACRAMENTO VALLEY AIR BASIN			Χ				

^{*} The area designated for lead is a county or portion of a county

2011
Area Designations for State
Ambient Air Quality Standards
HYDROGEN SULFIDE



C-22

California Ambient Air Quality Standards Area Designation for Hydrogen Sulfide*

	N	NT	U	Α		N	NT	U	Α
GREAT BASIN VALLEYS AIR BASIN					NORTH CENTRAL COAST AIR BASIN			Χ	
Alpine County			Χ		NORTH COAST AIR BASIN				
Inyo County				Χ	Del Norte County			Χ	
Mono County				Χ	Humboldt County				Χ
LAKE COUNTY AIR BASIN				Χ	Mendocino County			Χ	
LAKE TAHOE AIR BASIN			Χ		Sonoma County (portion)				
MOJAVE DESERT AIR BASIN					- Geyser Geothermal Area (2)				Χ
Kern County (portion)			Χ		- Remainder of County			Χ	
Los Angeles County (portion)			Χ		Trinity County			Χ	
Riverside County (portion)			Χ		NORTHEAST PLATEAU AIR BASIN			Χ	
San Bernardino County (portion)					SACRAMENTO VALLEY AIR BASIN			Χ	
- Searles Valley Planning Area (1)	Χ				SALTON SEA AIR BASIN			Χ	
- Remainder of County			Χ		SAN DIEGO AIR BASIN			Χ	
MOUNTAIN COUNTIES AIR BASIN					SAN FRANCISCO BAY AREA AIR BASIN			Χ	
Amador County					SAN JOAQUIN VALLEY AIR BASIN			Χ	
- City of Sutter Creek	Χ				SOUTH CENTRAL COAST AIR BASIN				
- Remainder of County			Χ		San Luis Obispo County				Χ
Calaveras County			Χ		Santa Barbara County				Χ
El Dorado County (portion)			Χ		Ventura County			Χ	
Mariposa County			Χ		SOUTH COAST AIR BASIN			Χ	
Nevada County			Χ						
Placer County (portion)			Χ						
Plumas County			Χ						
Sierra County			Χ						
Tuolumne County			Х						

^{*} The area designated for hydrogen sulfide is a county or portion of a county

^{(1) 52} Federal Register 29384 (August 7, 1987)

⁽²⁾ California Code of Regulations, title 17, section 60200(d)

2011
Area Designations for State
Ambient Air Quality Standards
VISIBILITY REDUCING
PARTICLES



California Ambient Air Quality Standards Area Designation for Visibility Reducing Particles

	N	NT	U	Α		N	NT	U	Α
GREAT BASIN VALLEYS AIR BASIN			Χ		SACRAMENTO VALLEY AIR BASIN			Χ	
LAKE COUNTY AIR BASIN				Χ	SALTON SEA AIR BASIN			Χ	
LAKE TAHOE AIR BASIN			Χ		SAN DIEGO AIR BASIN			Χ	
MOJAVE DESERT AIR BASIN			Х		SAN FRANCISCO BAY AREA AIR BASIN			Х	
MOUNTAIN COUNTIES AIR BASIN			Χ		SAN JOAQUIN VALLEY AIR BASIN			Χ	
NORTH CENTRAL COAST AIR BASIN			Х		SOUTH CENTRAL COAST AIR BASIN			Х	
NORTH COAST AIR BASIN			Х		SOUTH COAST AIR BASIN			Χ	
NORTHEAST PLATEAU AIR BASIN			Х						

Area Designations for the National Ambient Air Quality Standards

The following maps and tables show the area designations for each pollutant with a national ambient air quality standard for which at least one area in California is designated as nonattainment. These pollutants include ozone, PM10, PM2.5, and lead (particulate). Additional information about the federal area designations is available on the U.S. EPA website:

http://www.epa.gov/airprogm/oar/oagps/greenbk

Over the last several years, U.S. EPA has been reviewing the levels of the various national standards. The agency has already promulgated new standard levels for some pollutants and is considering revising the levels for others. Information about the status of these reviews is available on the U.S. EPA website:

http://epa.gov/airquality/urbanair/

Designation Categories

Ozone and suspended particulate matter (PM10). The U.S. EPA uses three categories to designate areas with respect to ozone and PM10:

- Attainment
- Nonattainment
- Unclassifiable

The national 1-hour ozone standard was revoked effective June 15, 2005, and the current area designations reflect the national 8-hour ozone standard of 0.08 ppm. U.S. EPA is currently in the process of reconsidering the level of the 8-hour standard and is expected to propose a revised level during Summer 2011.

Fine suspended particulate matter (PM2.5). The U.S. EPA uses two categories to designate areas with respect to PM2.5:

- Nonattainment
- Unclassifiable/Attainment

New national area designations for PM2.5 became effective December 14, 2009. These designations reflect both the annual average standard of 15 μ g/m³ and the recently revised (December 2006) 24-hour standard of 35 μ g/m³.

Lead (particulate). The U.S. EPA promulgated a new lead standard in October 2008. The new level of 0.15 μg/m³ for a 3-month average is ten times lower than the former lead standard. Effective December 31, 2010, several areas in the nation became nonattainment for lead, based on data collected during 2007 through 2009. All other areas were designated as unclassified. These unclassified designations will be resolved over the next several years, as data from a new, source-oriented monitoring network become available.

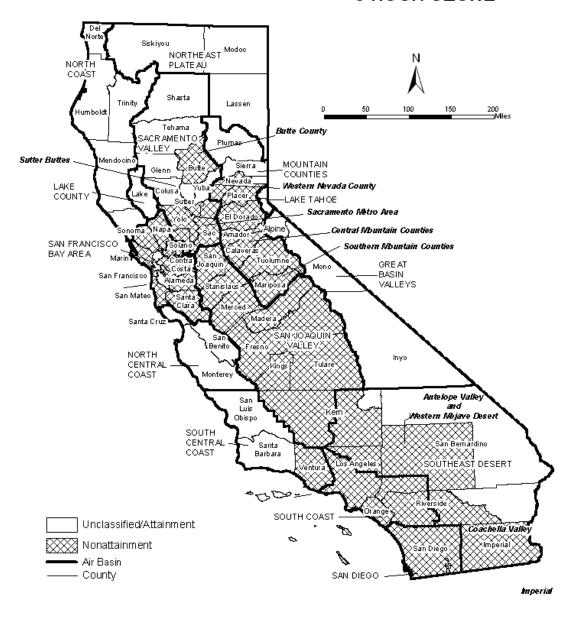
Designated Areas

From time to time, the boundaries of the California air basins have been changed to facilitate the planning process. The Board generally initiates these changes, and they are not always reflected in the U.S. EPA's area designations. For purposes of consistency, the maps in this attachment reflect area designation boundaries and nomenclature as promulgated by the U.S. EPA. In some cases, these may not be the same as those adopted by the Board. For example, the national area designations reflect the former Southeast Desert Air Basin. In accordance with Health and Safety Code section 39606.1, the Board redefined this area in 1996 to be the Mojave Desert Air Basin and Salton Sea Air Basin. The definitions and boundaries for all areas designated for the national standards can be found in Title 40, Code of Federal Regulations (CFR), Chapter I, Part 81.305. They are available on the web at:

http://www.access.gpo.gov/nara/cfr/waisidx 05/40cfr81 05.html

Once at this website, scroll down to Part 81.305 to view the California area designations.

Area Designations for National Ambient Air Quality Standards 8-HOUR OZONE



National Ambient Air Quality Standards Area Designations for 8-Hour Ozone*

	N	U/A		N	U/A
GREAT BASIN VALLEYS AIR BASIN		Х	SACRAMENTO VALLEY AIR BASIN (cont.)		
LAKE COUNTY AIR BASIN		Х	Sutter County		
LAKE TAHOE AIR BASIN		Х	- Sutter County (Sutter Buttes)	Х	
MOUNTAIN COUNTIES AIR BASIN			- Remainder of North Sutter County		Х
Central Mountain Counties			Tehama County		Х
- Amador County	Х		Yolo County	Х	
- Calaveras County	Х		Yuba County		Χ
Southern Mountain Counties			SAN DIEGO COUNTY	Х	
- Mariposa County	Х		SAN FRANCISCO BAY AREA AIR BASIN	Х	
- Tuolumne County	Х		SAN JOAQUIN VALLEY AIR BASIN	Х	
El Dorado County (portion) (2)	Х		SOUTH CENTRAL COAST AIR BASIN		
Nevada County			San Luis Obispo County		Х
- Western Nevada County	Х		Santa Barbara County		Х
- Remainder of County		Х	Ventura County		
Placer County (portion) (2)	Х		Area excluding Anacapa and San Nicolas Islands	Х	
Plumas County		Х	Channel Islands (1)		Х
Sierra County		Х	SOUTH COAST AIR BASIN (1)	Х	
NORTH CENTRAL COAST AIR BASIN		Х	SOUTHEAST DESERT AIR BASIN		
NORTH COAST AIR BASIN		Х	Kern County (portion)	Х	
NORTHEAST PLATEAU AIR BASIN		Х	Imperial County	Х	
SACRAMENTO VALLEY AIR BASIN			Los Angeles County (portion)	Х	
Butte County	Х		Riverside County (portion)		
Colusa County		Х	- Coachella Valley	Х	
Glenn County		Х	- Non-AQMA portion		Х
Sacramento Metro Area (2)	Х		San Bernardino County		
Shasta County		Х	- Western portion (AQMA)	Х	
			- Eastern portion (non-AQMA)		Х

^{*} Definitions and references for all areas can be found in 40 CFR, Chapter I, Part 81.305.
Although U.S. EPA lowered the 8-hour national ozone standard to 0.075 ppm, current area designations reflect the 0.08 ppm standard.

Santa Barbara County includes Santa Cruz, San Miguel, Santa Rosa, and Santa Barbara Islands.

Ventura County includes Anacapa and San Nicolas Islands.

Note that the San Clemente and Santa Catalina Islands are considered part of Los Angeles County, and therefore, are included as part of the South Coast Air Basin.

(2) For this purpose, the Sacramento Metro Area comprises all of Sacramento and Yolo Counties, the Sacramento Valley Air Basin portion of Solano County, the southern portion of Sutter County, and the Sacramento Valley and Mountain Counties Air Basins portions of Placer and El Dorado counties.

⁽¹⁾ South Central Coast Air Basin Channel Islands:

Area Designations for National

Ambient Air Quality Standards PM10 Del Norte Siskiyou | NORTHEASI^{Modoc} NORTH PLATEAU COAST Trinity Lassen . Humboldt Tehema SACRAMENTO 150 VALLEY_ Butte MOUNTAIN Glenn Sierra COUNTIES LAKE -Nevada Colusa COUNTY Placer LAKE TAHOE El Dorado County SAN FRANCISCU BAY AREA Marin Joaquii Costa. GREAT neda Stanislaus Santa Clara BASIN Alameda VALLEYS Santa Cruz SAN JOAQUIN Benito VALLEY: Valley Coso NORTH Junction CENTRAL Trona COAST Joacuin Luis Obispo Valley ndian We is Valley Santa SOUTH Barbara CENTRAL COAST SOUTH COAST Valley Unclassified San Diego Attainment Nonattainment SAN DIEGO COUNTY. Air Basin County Source Date:

February 2011

Air Quality Data Branch, PTSD

National Ambient Air Quality Standards Area Designations for Suspended Particulate Matter (PM10)*

	N	U	Α		N	U	Α
GREAT BASIN VALLEYS AIR BASIN				SAN DIEGO COUNTY		Х	
Alpine County		Χ		SAN FRANCISCO BAY AREA AIR BASIN		Χ	
Inyo County				SAN JOAQUIN VALLEY AIR BASIN			Χ
- Owens Valley Planning Area	Х			SOUTH CENTRAL COAST AIR BASIN		Χ	
- Coso Junction			Χ	SOUTH COAST AIR BASIN (1)	Х		
- Remainder of County		Χ		SOUTHEAST DESERT AIR BASIN			
Mono County				Eastern Kern County			
- Mammoth Lake Planning Area	X			- Indian Wells Valley			Χ
- Mono Lake Basin	X			- Portion within San Joaquin Valley Planning Area	Х		
- Remainder of County		Χ		- Remainder of County		Χ	
LAKE COUNTY AIR BASIN		Х		Imperial County			
LAKE TAHOE AIR BASIN		Χ		- Imperial Valley Planning Area	Х		
MOUNTAIN COUNTIES AIR BASIN				- Remainder of County		Χ	
Placer County (portion) (2)		Х		Los Angeles County (portion)		Χ	
Remainder of Air Basin		Х		Riverside County (portion)			
NORTH CENTRAL COAST AIR BASIN		Х		- Coachella Valley (1)	Х		
NORTH COAST AIR BASIN		Х		- Non-AQMA portion		Χ	
NORTHEAST PLATEAU AIR BASIN		Χ		San Bernardino County			
SACRAMENTO VALLEY AIR BASIN				- Trona	Х		
Butte County		Χ		- Remainder of County	Х		
Colusa County		Х					
Glenn County		Х					
Placer County (portion) (2)		Х					
Sacramento County (1)	Х						
Shasta County		Х					
Solano County (portion)		Х					
Sutter County		Χ					
Tehama County		Χ					
Yolo County		Х					
Yuba County		Х					

^{*} Definitions and references for all areas can be found in 40 CFR, Chapter I, Part 81.305.

(1) Air quality in Sacramento, South Coast, and Coachella Valley meets the national PM10 standards. Requests for redesignation to attainment have been submitted to U.S. EPA

⁽²⁾ U.S. EPA designation puts the Sacramento Valley Air Basin portion of Placer County in the Mountain Counties Air Basin.

Area Designations for National Ambient Air Quality Standards PM2.5



National Ambient Air Quality Standards Area Designations for Fine Particulate Matter (PM2.5)*

		U/			U/
	N	Α		N	Α
GREAT BASIN VALLEYS AIR BASIN		Х	SAN DIEGO COUNTY		Х
LAKE COUNTY AIR BASIN		Х	SAN FRANCISCO BAY AREA AIR BASIN	X	
LAKE TAHOE AIR BASIN		Х	SAN JOAQUIN VALLEY AIR BASIN	Х	
MOUNTAIN COUNTIES AIR BASIN		Х	SOUTH CENTRAL COAST AIR BASIN		Χ
NORTH CENTRAL COAST AIR BASIN		Х	SOUTH COAST AIR BASIN (4)	Х	
NORTH COAST AIR BASIN		Х	SOUTHEAST DESERT AIR BASIN		
NORTHEAST PLATEAU AIR BASIN		X	Imperial County (portion) (5)	Х	
SACRAMENTO VALLEY AIR BASIN			Remainder of Air Basin		Χ
Butte County (portion) (1)	Х				
Sacramento Metro Area (2)	Х				
Sutter County (3)	Х				
Yuba County (portion) (3)	Х				
Remainder of Air Basin		Х			

^{*} Definitions and references for all areas can be found in 40 CFR, Chapter I, Part 81.305.

⁽¹⁾ City of Chico and surrounding areas

⁽²⁾ For this purpose, Sacramento Metro Area comprises all of Sacramento and portions of El Dorado, Placer, Solano, and Yolo Counties.

⁽³⁾ Comprises all of Sutter and western portion of Yuba County.

⁽⁴⁾ Those lands of the Santa Rosa Band of Cahulla Mission Indians in Riverside County are designated Unclassifiable/Attainment.

⁽⁵⁾ That portion of Imperial County encompassing the urban and surrounding areas of Brawley, Calexico, El Centro, Heber, Holtville, Imperial, Seeley, and Westmorland.

Area Designations for National Ambient Air Quality Standards LEAD



TABLE 14

National Ambient Air Quality Standards Area Designations for Lead (particulate)

	N	U/A		N	U/A
GREAT BASIN VALLEYS AIR BASIN		Х	SAN DIEGO COUNTY		Х
LAKE COUNTY AIR BASIN		Х	SAN FRANCISCO BAY AREA AIR BASIN		Х
LAKE TAHOE AIR BASIN		Х	SAN JOAQUIN VALLEY AIR BASIN		Х
MOUNTAIN COUNTIES AIR BASIN		Х	SOUTH CENTRAL COAST AIR BASIN		Х
NORTH CENTRAL COAST AIR BASIN		Х	SOUTH COAST AIR BASIN		
NORTH COAST AIR BASIN		Х	Los Angeles County (portion) (1)	X	
NORTHEAST PLATEAU AIR BASIN		X	Remainder of Air Basin		Х
SACRAMENTO VALLEY AIR BASIN		Х	SOUTHEAST DESERT AIR BASIN		Х

⁽¹⁾ Portion of County in Air Basin, not including Channel Islands